


# IP-S3 HD1

**Mobile Mapping System** 






# Superior performance for collecting high-density point clouds in a compact and light weight body

- Easy mounting setup Ultra-compact and lightweight design
- High-speed and high-density point cloud acquisition
- Portable carrying case ensures security
- Efficient for mapping and GIS data updating
- World's first Play Back function to check and review the acquired data

# Efficiently collect massive spatial data with high-density 3D Point clouds data over a large area.



### Highly effective to obtain 3D spatial information in shorter time and in lower cost.



### **Ultra-compact**, lightweight

The IP-S3, in a twice as compact design as its predecessor, enables mounting and set up even on a small car which can drive relatively narrow street.

Only one person is required to mount and dismount the system on to and from a car roof.



### **Acquire high-density point cloud data**

IP-S3 obtains high-quality data. High-speed scanning of 700,000 points-persecond provides detailed shapes of objects along the driving route. Six 5 MP cameras, capture the high-resolution image data of 360 degrees around the car.



### Instant preview of acquired data

Play back function to view the data along with the driving route, just after completing the session.

This ensure if the data covers what are necessary to acquire, before return to the office.



## Portable carrying case for easy transport and secure storage

A portable carrying case is provided to protect the system for transportation and storage. It can be easily taken to a secure area to avoid damage or theft during overnight trips.


### Measurement



Drive through the area that need to be measured

### **Acquired Data**

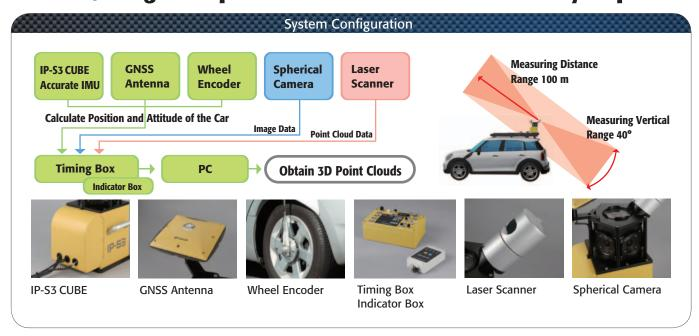




Point cloud data (before texture mapping)
Omnidirectional Image

# IP-S3 HD1

## Position, image and point cloud data all are collectively acquired



## 3D point cloud data can be utilized for a variety of applications

### Topo measurement at civil engineering site






**Topographic Mapping** 





**Investigation at Steep slope surface** 





**Landscape Simulation** 









Fiming box	
Dimensions	260 (W) x 160 (D) x 121 (H) mm
Weight	3.0Kg
Dustproof / Waterproof	IP65
Input Voltage	9V-36V
Cube	
Dimensions	300 (W) x 500 (D) x 600 (H) mm
Weight	18.0 Kg (including all sensors)
Mount kit	
Dimensions	680 (W) x 173 (D) x 1339 (H) mm (when slide shortened)
	680 (W) x 173 (D) x 1339 (H) mm (when slide extended)
Weight	16.0 Kg (w/o roof carrier)
GNSS Receiver	
Number of channel	226 channel
GPS	L1 / L2 carrier, L1CA, L1P, L2P
GLONASS	L1 / L2 carrier, L1CA, L1P, L2P
Data update	10Hz
Static survey accuravy	H: ±3.0mm +0.5mm / V: ±3.0mm +0.5mm
Kinematic survey accuracy	H:±10mm+1ppm/V:±15mm+1ppm
Dustproof / Waterproof	IP67
MU	
Gyro bias stability	1°/hr
Acceleration bias stability	7.5 mg
aser scanner	
Point density	700000 points / sec
Valid range	100m
Dustproof / Waterproof	IP67
Spherical camera	
Camera unit	CCD camera (6 pcs)
Maximum resolution	8000 x 4000 pixel
Maximum image capturing speed	10 fps
Wheel encoder	
Pulse rate	2500 PPR

### High-speed and more automated post-processing software



### **Mobile Master Field (MMF) software**

The MMF software monitors and controls IP-S3 data acquisition with simple operation.

- With intuitive menus, operation in the cockpit is stress-free.
- Status of all connected sensors can be monitored in real time.
- The included Play Back function to preview the acquired data along with the driven route to check, before going back to the office, if all the necessary area has been measured and data are captured.








### **Mobile Master Office (MMO) software**

The MMO software is the post-processing software for PC's which provides intuitive and speedy data processing and analysis with a new processing engine.

- Capable to quickly display a large volume of point cloud data and provide smooth operation for data processing and analysis.
- Improved accuracy of car position and trajectory with the enhanced processing engine.







#### **TOPCON CORPORATION**

75-1 Hasunuma-cho, Itabashi-ku, Tokyo 174-8580, Japan Phone: (+81)3-3558-2993 Fax: (+81)3-3960-4214 www.topcon.co.jp

- Specifications subject to change without notice.
- Windows® is a registered trademark of Microsoft Corporation in the United States and other countries.
- Bluetooth\* word mark and logos are registered trademarks owned by Bluetooth SIG, Inc. and any use of such marks by Topcon is under license.
- Other trademarks and trade names are those of their respective owners.

#### Your local Authorized Topcon dealer is: